



## SA POWER NETWORKS


### BUSHFIRE MODELLING FINAL DRAFT

**WILLIS RISK SERVICES** 

**OCTOBER 2014** 

# **DISCLAIMER** This analysis has been prepared by Willis on condition that it shall be treated as strictly confidential and shall not be communicated in whole, in part, or in summary to any third party without written consent from Willis.







### **CONTENTS**

EXECUTIVE SUMMARY	1
OBJECTIVE	3
SUPPLIED DATA	4
RESIDENTIAL PROPERTY DAMAGE	5
BODILY INJURY	36
OTHER COSTS	39
CONCLUSION	40
APPENDICES	41



#### **OBJECTIVE**

Willis undertook work in 2013 ("SA Power Networks Bushfire Modelling: December 2013") to determine the maximum probable loss (the maximum that could be expected from a realistic event) following a bushfire caused by SA Power Networks. The 2013 work involved assessment of four South Australian regions. Willis has undertaken analysis of six additional regions using the 2013 report methodology with the objective of determining the maximum probable loss for each of these regions.



I	





<b>.</b>		
	_	
• •		
- 5		










•	
<u>!</u>	




_	



























































































































l	







## APPENDICES

